

# جزر دبي Dubai Islands

## PROJECT BACKGROUND

#### LOCATION

Dubai Islands are situated at the mouth of Dubai Creek. The northern most manmade islands along the Dubai City coastline.

#### SIZE

Dubai Islands are made up of five islands, totaling 17 square kilometers of development area.

#### **CURRENT CONDITIONS**

Island A has been planned and partially under construction.

Islands B, C, D and E are currently being repositioned to reflect the market change towards lower density hospitality destination and residential communities.







# LOCAL CONTEXT





## **DESIGN BRIEF**

Provide a vision master plan for Dubai Islands that ties into **DUBAI 2040 goals.** 

Review the previous master plans with the intent of **repositioning existing and committed Dubai Islands offerings.** 


**Create resort lifestyle destinations and communities** with lower-density villas and mid-density apartments.

Maximize real estate premiums along the golf courses, beaches, and marina.

**Create open space systems** that provide venues for sports, entertainment and recreation amenities.

Create convenient and diverse movement experiences for residents and guests through a well-connected and multi-modal circulation network.

**Optimize waterfront views and activities** to emphasize the location on the Dubai coast and realize the site's development potential.



Dubai Islands 5TAGE 2 | VISION PLAN 4

## **DUBAI MASTER PLAN 2040**

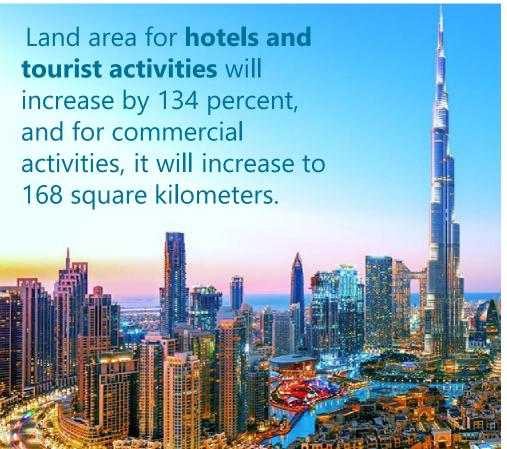


The length of **public beaches** 

will increase by 400 percent.









Emirate's total area.

**Nature reserves** and rural natural areas will constitute 60 percent of the









**Dubai Islands** 

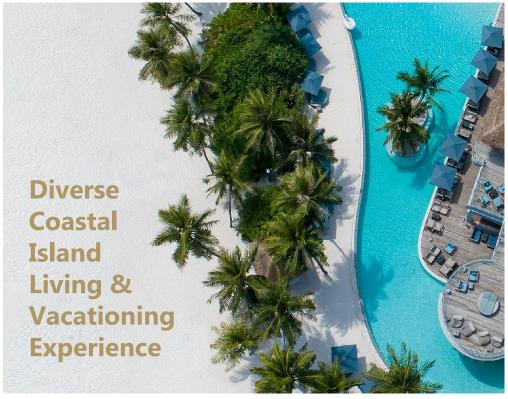
# Dubai Islands

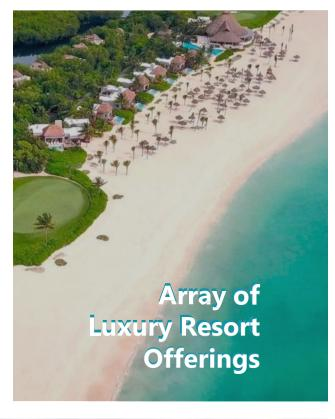
Escape to a World Class Enchanting Island of Green and Blue An Oasis Next to the City but Worlds Away



## **PROJECT VISION**













Dubai Islands

STAGE 2 | VISION PLAN

## **KEY FACTS LOCATION**



Resorts & Hotels



kilometers Beach Length



Marinas



18-Hole Golf Course 9-Hole Golf Course










## **ILLUSTRATIVE PLAN**

#### **LEGEND**

- Wellness Resort
- 2 Eco Resort
- 3 18-Hole Golf Course
- 4 Scenic Drive
- 5 Oasis Park
- 6 Family Resort
- Marina Village
- 8 Beach Front Resort
- Beach Front Residential
- Water Front Hotels & Apt
- Private Marina Club
- 12 Signature Estate Lots
- 13 Clubhouse
- 9-Hole Golf Course
- Boutique Mixed Use Village
- 16 Sports Club and Aquatic Center
- 17 Beach Club
- 18 Mall
- Urban Island Residential
- 20 Destination Art & Cultural District
- Golf Club/ Sports Club







# **COMMITTED PLOTS PLAN**

## **LEGEND**

Committed Plot

Utility Plot

Released for Settlement Plot

Water Channels







## **ILLUSTRATIVE PLAN**

## Island C

# Oasis Island


- Blue & Green layered amenities for everyone
- 4 Resorts & Districts: Wellness, Eco, Family & Sports
- Marina Village Core
- Golf: 18 holes
- Private Villa Enclaves: Golf community, beachfront community, oasis park community
- Integrated oasis landscape connecting all districts & resorts

#### **LEGEND**

- Wellness Resort
- 2 Beach Front Low Density Residential
- Security Station
- 4 Eco Resort
- **5** 18-Hole Golf Course
- **6** Golf Residential
- **7** Beach Club
- 8 Oasis Park
- Family Resort
- **10** Golf Driving Range
- Golf Clubhouse
- Sports Fields
- **13** Sports Resort
- Marina
- Marina Village
- 6 Entry Portal
- 17 Beach







## **DISTRICT PLAN**

## Island C

## Marina Village District

Mixed-use hotel, branded residence, retail, dining and entertainment.

#### **Family Resort District**

All age family oriented resort destination

## Private Golf/ Oasis Park Community District

Premium waterfront and golf residential community with an extensive oasis park open space systems

## Wellness Resort/ Residential Community District

Luxury wellness resort and spa with beachfront villas

#### **Eco-Resort District**


Environmentally sensitive eco-lifestyle oriented resort




## **CHARACTER IMAGERY**

## Island C




















# FAMILY RESORT, GOLF & GOLF RESIDENTIAL

Island C



# ISLAND C-VIEW FROMBAY

Island C



# WELLNESS RESORT



# LAND USEPLAN

## Island C


#### **STATISTICS**

	Total Land Area	778 ha
	Number of Resorts / Hotels (includes existing plots)	4
	Resorts/ Hotels (Total keys)	2,657
	Total number of Villas : Low-Density (#of units)	357
	Total number of Villas : Mid-Density (#of units)	285
	Club Facilities (Total BUA)	26,351 m <sup>2</sup>
	Mixed-Use Marina Village (Total BUA)	88,516 m <sup>2</sup>
	Community Facilities (Total BUA)	31,612 m <sup>2</sup>
	Park & Open Space (Total Land Area)	1,121,249 m <sup>2</sup>
À	Golf (Total Land Area)	999,296 m²
01	Waterfront Edge (Total Land Area)	756,410 m <sup>2</sup>

#### **LEGEND**



Dubai Islands





# جزردبي Dubai Islands

